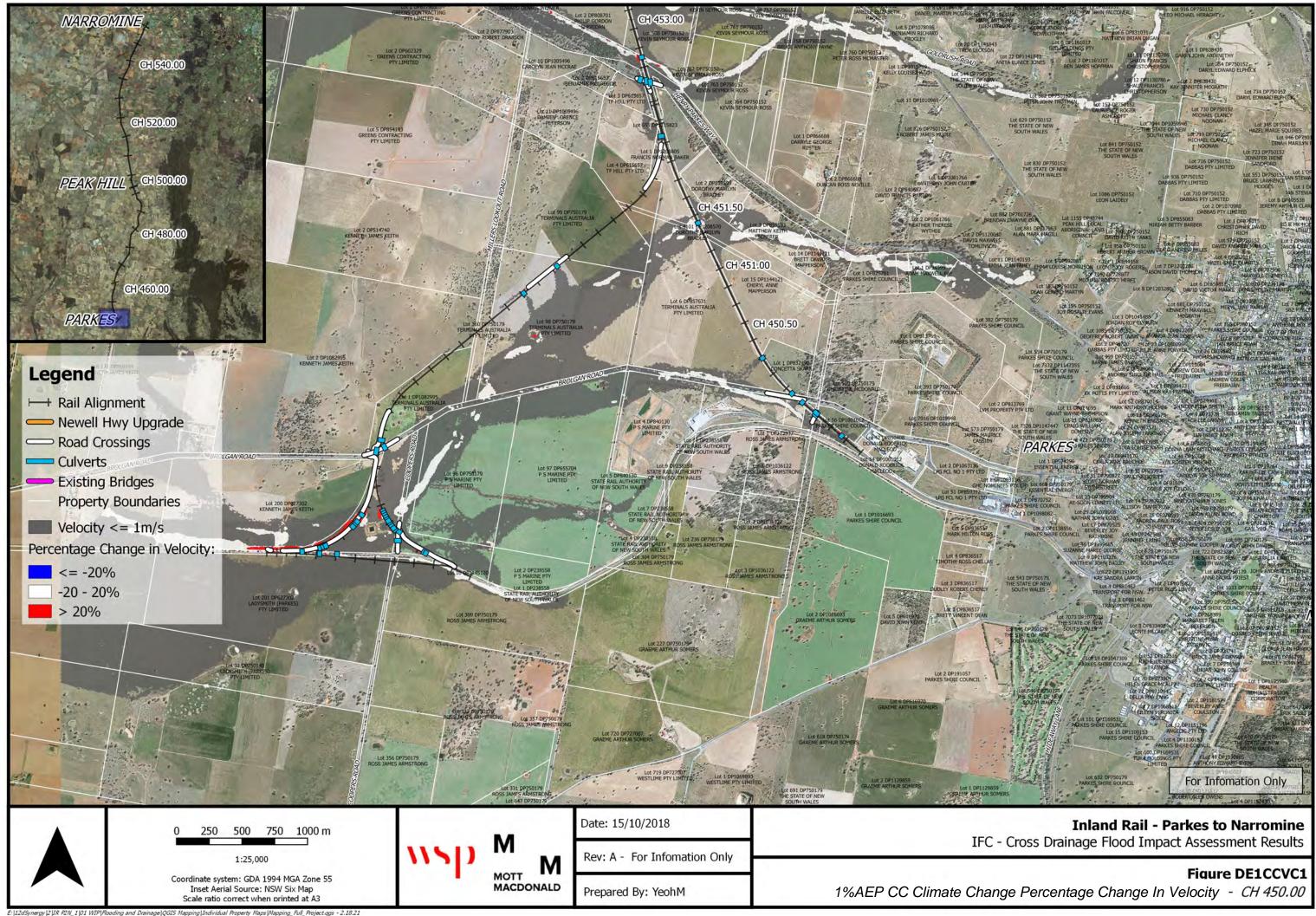
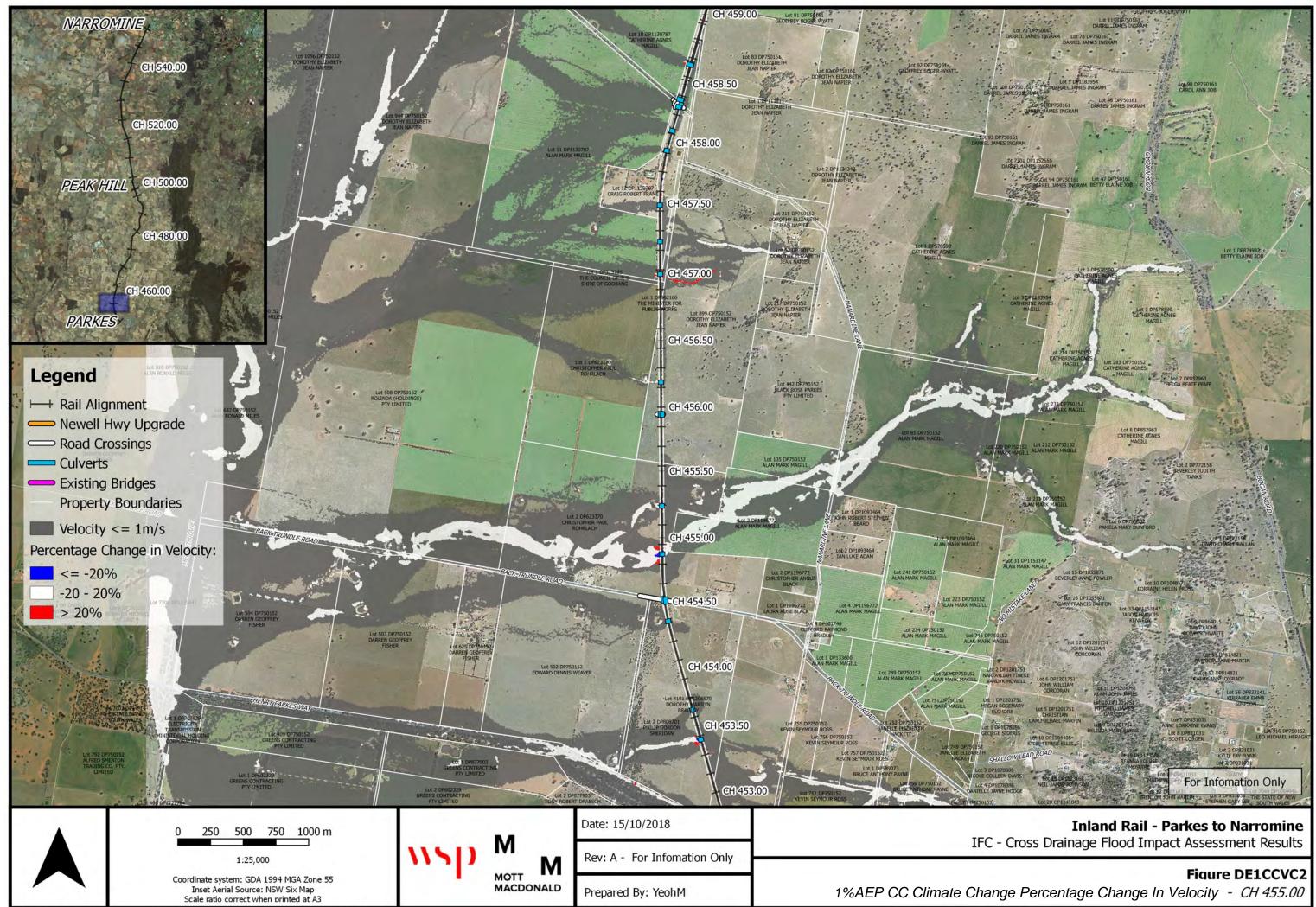
# Appendix C

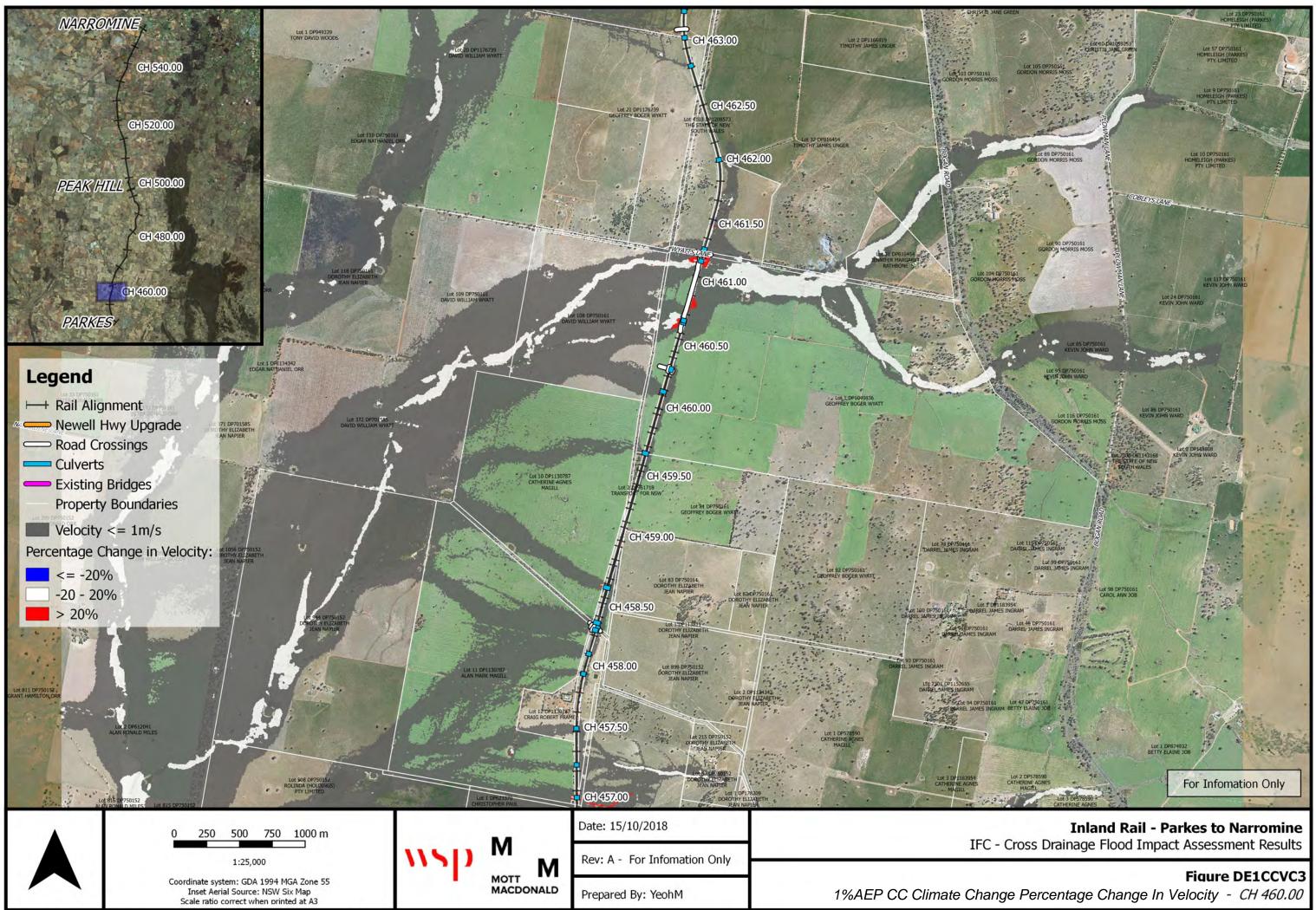
### **Design Conditions Flood Maps**

- C1 Flood Level Change (Afflux) 39% AEP
- C2 Flood Level Change (Afflux) 10% AEP
- C3 Flood Level Change (Afflux) 1% AEP
- C4 Flood Level Change (Afflux) 1% AEP with climate change
- C5 Flood Velocity Change 39% AEP
- C6 Flood Velocity Change 10% AEP
- C7 Flood Velocity Change 1% AEP
- C8 Flood Velocity Change 1% AEP with climate change
- C9 Flood Duration Change 39% AEP
- C10 Flood Duration Change 10% AEP
- C11 Flood Duration Change 1% AEP
- C12 Flood Duration Change 1% AEP with climate change

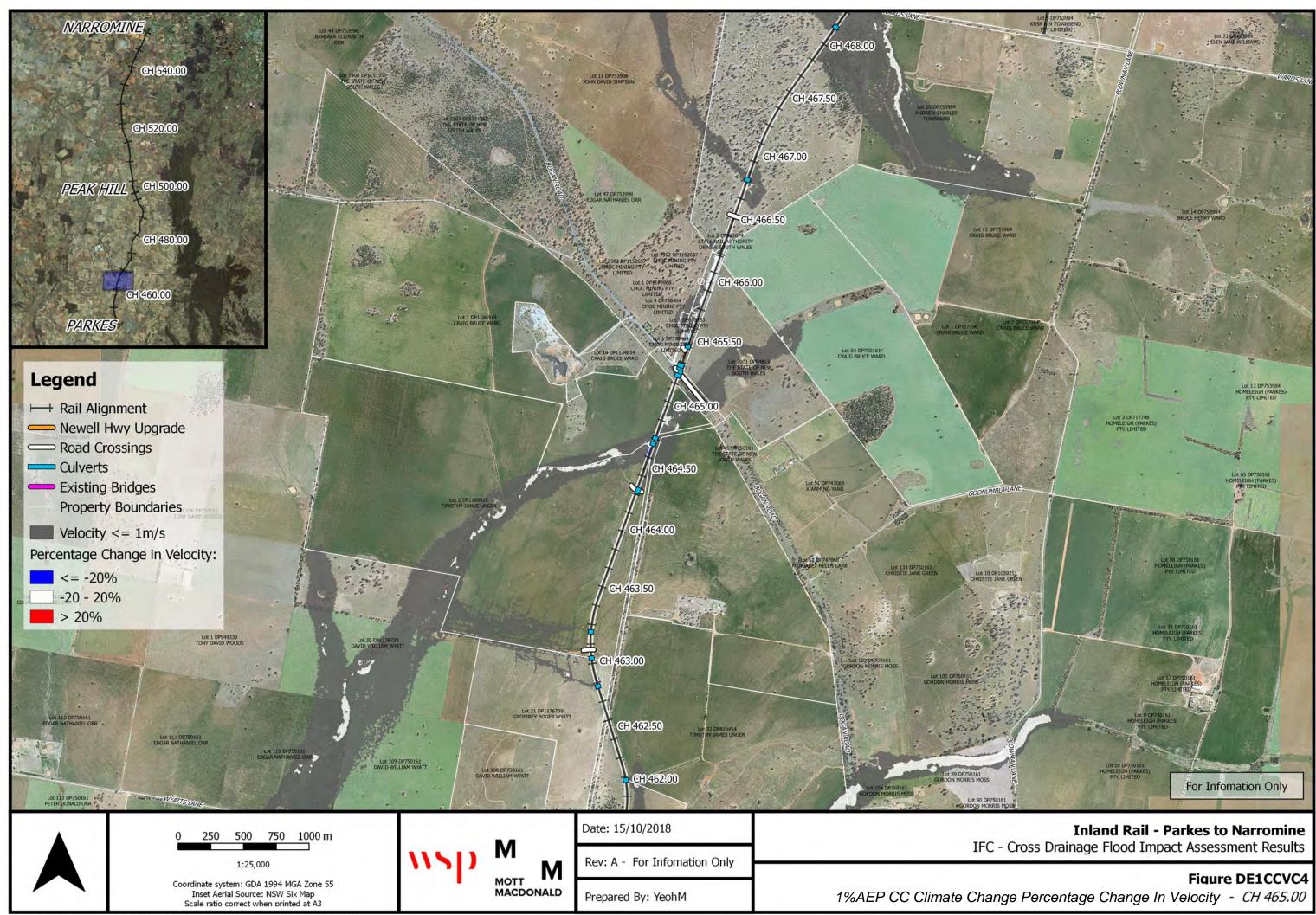


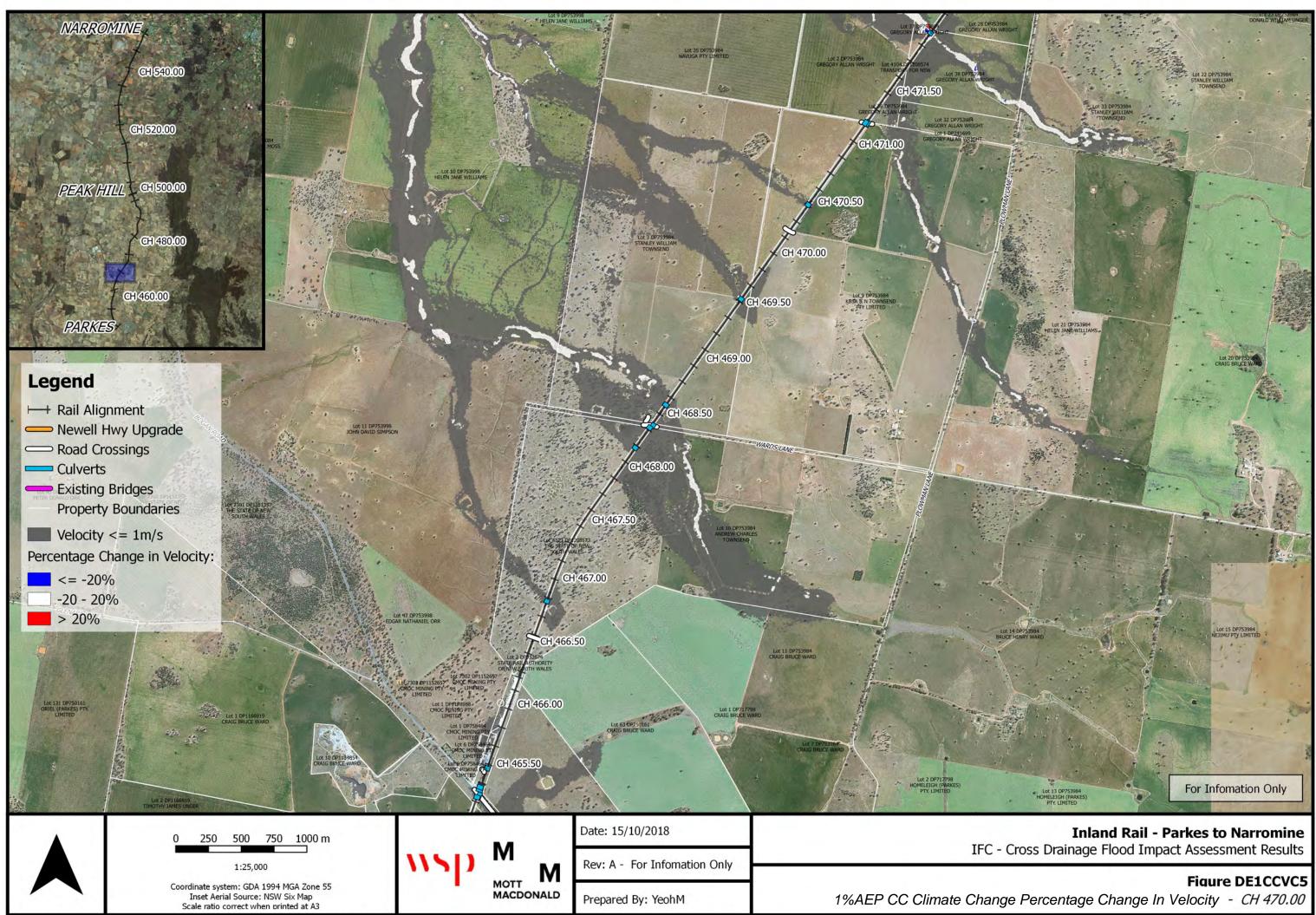


ergy |2 |IR P2N\_1 |01 WIP|Flooding and Drainage|QGIS Ma vject.qgs - 2.18.21



rgy |2 |IR P2N\_1 |01 WIP |Flooding and Drainage |QGIS Ma oject.qgs - 2.18.21






rgy 2 IR P2N\_1 01 WIP Flooding and Drainage QGIS Map noject.ggs - 2.18.21

	NARROMINE	Let 36 09754001 K85.A. AND N ATROWNSEND PTY LED	Lo DONALI	t 5 DP754001 D WILLIAM UNGER	DONALB WILLIAM UNGER Lot 52 DP754001 DONALD WILLIAM UNGER	4105 DF 200576	PETER
	CH 540.00 CH 520.00	A REAL PROVIDENCE OF THE REAL PROVIDENC			Lot 1 DP564588 RAVUGA PTY LIMITED DONALD WILLIAM UNCER	CH 475.00 LC 22 DP1002520 PETER JAMES ONGER CH 474.50	Lor 32 DP7 PETER JAMES
	PEAK HILL CH 500.00 CH 480.00 CH 460.00		NOT 24 OP753984 NAVUCA PTY LINITED		LOC T: DP2:4868 ECONT ALLAN VICIONT CONT ALLAN VICIONT CREDORY ALLAN WRIGHT CREDORY ALLAN WRIGHT CREDORY ALLAN WRIGHT	Renzes A Lihoratty CH 474.00 D CH 474.00 CH 473.50 CH 473.50	Lot.
100	egend + Rail Alignment		Lor 35 DP/53984 NAVUGA PTV LIMITED		CH 4 Lot 4104 DD M8574 TRANSPORTED RISK GREGORY ALLAN WENCE CH 472.50	73.00	LUI 23 DY253994 DONALD WILLIAM UNGER
	<ul> <li>Newell Hwy Upgrade</li> <li>Road Crossings</li> <li>Culverts</li> <li>Existing Bridges Property Boundaries</li> </ul>			Liot 2 DP/5 GREGORY ALLAN	CH1472.00 Lor 38 OPP5394 GECORY ALLAN WRIGHT CH1471.50	ELGE 33 OP753984 STANLEY MULLIAM STANLEY MULLIAM	Lot 22 DP753984 STANLEY WILLIAM TOWNSEND
Pero	Velocity <= 1m/s centage Change in Velocity <= -20% -20 - 20% > 20%			1	CHE 471.00 CHE CORV ALLAN WEIGHT CHE 471.00	UNISQUE	
	- arrange	STATES WILLIAM TOWNSERD	CH 46		ot 9 DP753984 A & N TOWNSEND PTY LIMITED	Tor 21 DP753984 HELEY: TANE WILLIAMS	LOR 20 DP75 3585 CRAIG BRUCE WARD
P	Lot 11 DP253998 JOHN DAVD SIMPSON		CH 469.00				
	0 2	50 500 750 1000 m	uso	Μ	Date: 15/10/2018 Rev: A - For Infomation Only		IFC - (
	Coordinat	1:25,000 e system: GDA 1994 MGA Zone 55	<b>''</b> '''	MOTT M			
	Inse Scale r	e system: GDA 1994 MGA Zone 55 t Aerial Source: NSW Six Map atio correct when printed at A3		MACDONALD	Prepared By: YeohM	1%AEP	CC Climate Change

E: |12dSynergy |2 |IR P2N\_1 |01 WIP |Flooding and Drainage |QGIS Mapping |Individual Property Maps |Mapping\_Full\_Project.qgs - 2.18.21



Inland Rail - Parkes to Narromine Cross Drainage Flood Impact Assessment Results

Figure DE1CCVC6 ge Percentage Change In Velocity - CH 472.00



0 250 500 750 1000 m			Date: 15/10/2018		
1:25,000	1150	M M	Rev: A - For Infomation Only	IFC - Ci	
Coordinate system: GDA 1994 MGA Zone 55 Inset Aerial Source: NSW Six Map Scale ratio correct when printed at A3		MOTT MACDONALD	Prepared By: YeohM	1%AEP CC Climate Change	

E: |12dSynergy |2 |IR P2N\_1 |01 WIP |Flooding and Drainage |QGIS Mapping |Individual Property Maps |Mapping\_Full\_Project.qgs - 2.18.21

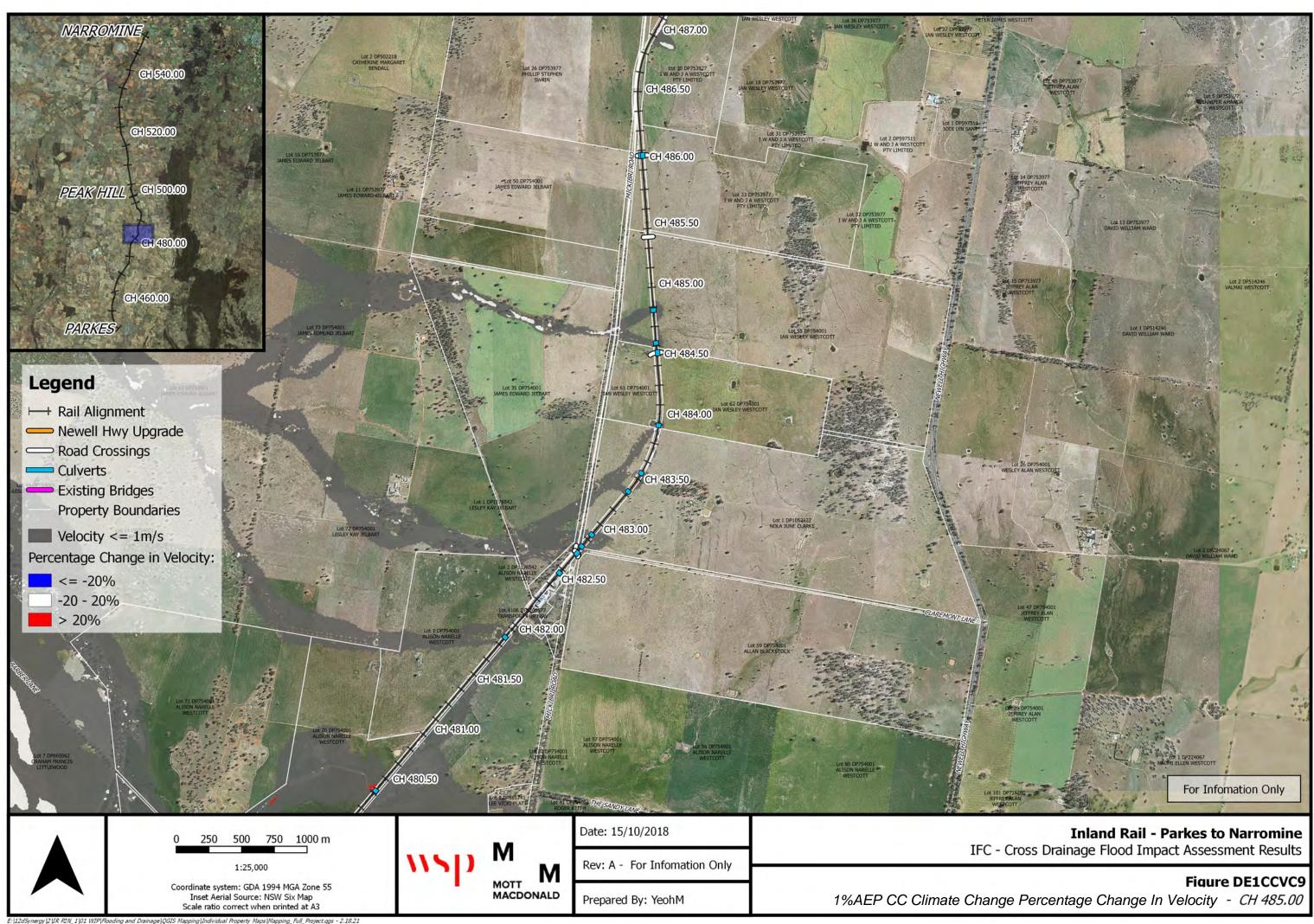
Percentage Change In Velocity - CH 475.00

CH 540.00	JA DO I RART	LOX 12 DP764001 ES EDMUNIO JELBART	Lot. 73 DP75400	A BART Lot 35 DP754001 JAMES EDWARD JELBART LOS 1 DP1/7642 LESLEY KAY JELBART
CH 520.00	Lot 13 DP754001 LESLEY MAY BEBART		LOL 72 DP/54001 LESLEY KAY JELBART	La 2 DBI 78542 ALSO TABLE VESTAL
PEAK HILL CH 500.00			Lot 1 Alloo	CH-482.00
CH 480.00 CH 460.00 PARKES		LRE 71 DP754001 ALISON NARELLE WESTCOTT		CH 481.50 CH 481.50 LD 2 DR5174 Alson NARELE VISTOR VISION LD 2 DR51745 Alson NARELE VISTOR VISION Alson NARELE VISTOR VISION Alson NARELE
Legend	Lot 76 DE754001 GRAHAM PLANCIS	EARDER	CH 480.50 CH 480.00 CH 480.00 CH 479.50 The metry of the second s	List 1 Disso 1741 EX VICT PLAT
Velocity <= 1m/s Percentage Change in Velocity: <-= -20% -20 - 20%	AT DP169017 HAM RRANCIS TITLEWOOD		CH 479.00	P107543
> 20%	Lor 49 pp 7500	State	Lot 4100 CP 208576 TRANSPORTION NSW Lot 4 DP7075935- ROBYN LEE BLACKSTOCK CFH 44788.000	ERACKSTOCK
Lot 18 DP754001 K.B.S.A. AND N TOWNSEND PTY/TD Lot 23 DP754001 CONALD WILLIAM UNGER	· · · ·	Diure	CH 477750 Lot 21 DP754003 ROBYN LEE BLACKSTOC CH 4777.000	Lor 30 DP754001 ROGER KEITH ARMSTRONG -
0 250 500 750 1000 m 1:25,000	WSD	M H	Date: 15/10/2018 Rev: A - For Infomation Only	IFC - 0
Coordinate system: GDA 1994 MGA Zone 55 Inset Aerial Source: NSW Six Map Scale ratio correct when printed at A3		MOTT	Prepared By: YeohM	1%AEP CC Climate Chang

F-112dSynemy 2118 P21	1 101 WIP Flooding and	Drainagel OGIS Ma	anning Individual	Annerty A	lans Manning	Full Project on	s - 2 18



Figure DE1CCVC8 1%AEP CC Climate Change Percentage Change In Velocity - CH 480.00



	Ent 26 DRYSSATT PRILIP STEPHEN SWAIN	REPAIRS IN LIG 25 PROVE UNIT OF AN ANALY AND AN ANALY ANALY AND ANALY ANALY AND ANALY ANALY ANALY ANALY ANAL	LUI DESIZIO
0 250 500 750 1000 m 1:25,000 Coordinate system: GDA 1994 MGA Zone 55 Inset Aerial Source: NSW Six Map		Date: 15/10/2018 Rev: A - For Infomation Only Prepared By: YeohM	IFC - 1%AEP CC Climate Chang
E:  12d5ynergy  2  IR P2N_1  01 WIP Rooding and Drainage QGIS Mapping  Individual Property Maps  Mapping_Full_Project.qgs - 2.18.21			i MEF UU UIIIIale Ullarig



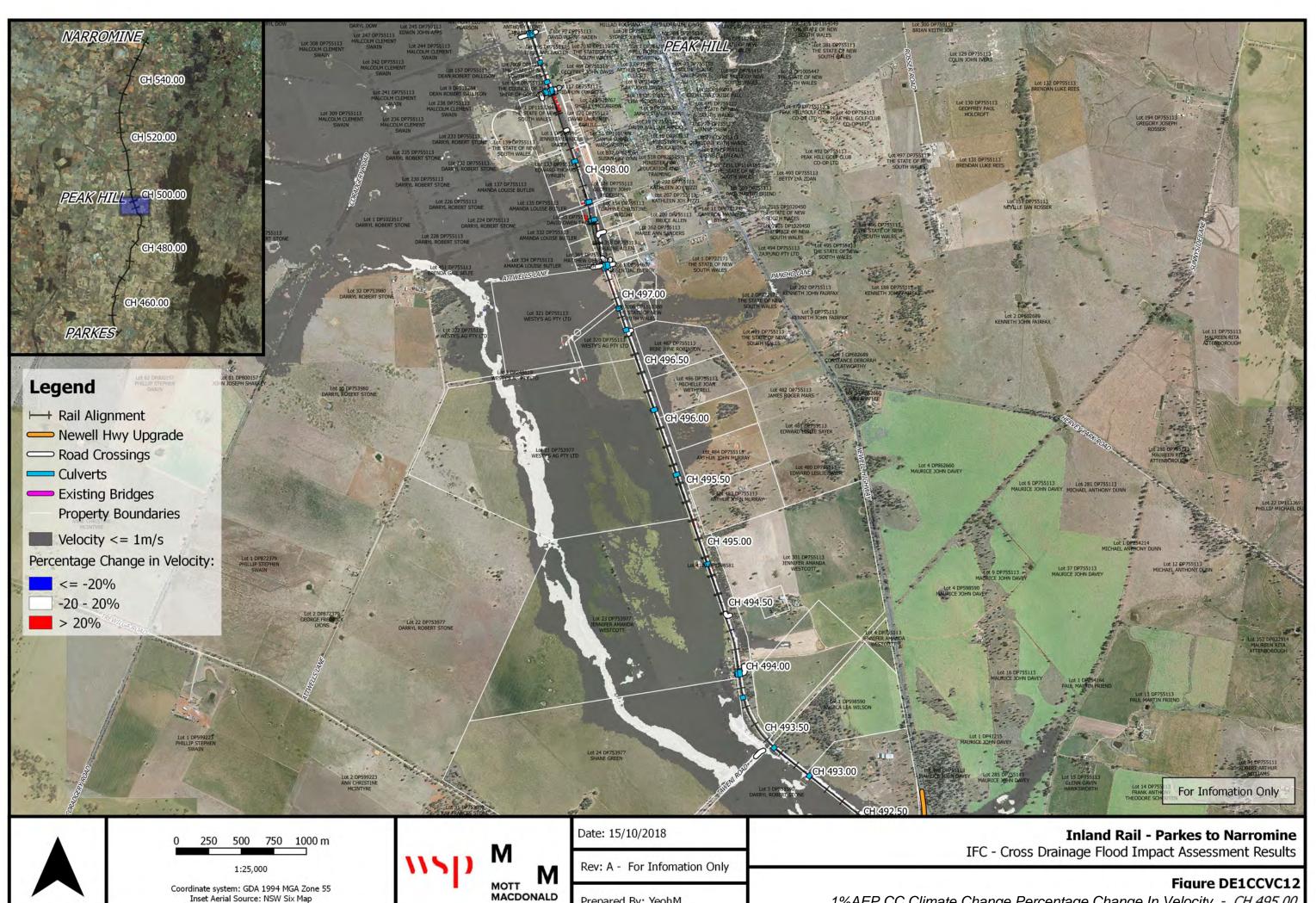
Figure DE1CCVC10 ge Percentage Change In Velocity - CH 490.00

CH 540.00 CH 520.00 CH 520.00 CH 500.00 CH 500.00	CH 495.00 Len view Biometric Biometric CH 4941.50	Lot 4 DP598590 NAURICE JOHN DAY IEVA DP755113 IEVAIIFER ANADA NESTCOM	Lot 6 DP755113 MAURICE JOHN DAVEY Let 281 DP755113 MICHAEL ANTHONY DUNN Let 12 DP55214 MICHAEL ANTHONY DUNN Let 37 DP755113 MAURICE JOHN DAVEY Let 37 DP755113 MAURICE JOHN DAVEY
CH 480.00 CH 460.00 PARKES Legend H Rail Alignment	Here it	Dela Desesso Dicela Lea Wilson	Let 16 DP755113 Murcles JOHN DAVEY DP31215 GHI MARTIN FRIEND DP31215 GHI MARTIN FRIEND Let 13 DP755113 GLENN GAVIN HAWKSNORTH Lit 10 P735113 GLENN GAVIN HAWKSNORTH
<ul> <li>Newell Hwy Upgrade</li> <li>Road Crossings</li> <li>Culverts</li> <li>Existing Bridges Property Boundaries</li> <li>Velocity &lt;= 1m/s Percentage Change in Velocity:</li> <li>&lt;= -20%</li> <li>-20 - 20%</li> </ul>	DARRYL ROBERT STONE		HAR HAR HAR HAR HAR HAR HAR HAR
Section 2000	DPS02218 ref MARGARET NDGLL Lot 26 PP753977 Bell Har PFREndet	ERIEST23 THEW SWAIN Lot 2 DP272128 UN VESTER VESTER Lot 2 DP272128 UN VESTER VESTER CH 489.00	PERK HILL LOCAL DENK HILL ROAD DENK HILL ROAD DE
0 250 500 750 1000 m	M	Date: 15/10/2018	IFC - C
1:25,000 Coordinate system: GDA 1994 MGA Zone 55 Inset Aerial Source: NSW Six Map Scale ratio correct when printed at A3	MOTT MACDONALD	Rev: A - For Infomation Only Prepared By: YeohM	1%AEP CC Climate Change

E-112dSuparay 12170 02N	1101 W/TPI Floading and	Drainagel OCTE Ma	mainal Individual	Donachi Ma	aclManning Ful	Deniast and .	2 10



Figure DE1CCVC11 1%AEP CC Climate Change Percentage Change In Velocity - CH 492.00

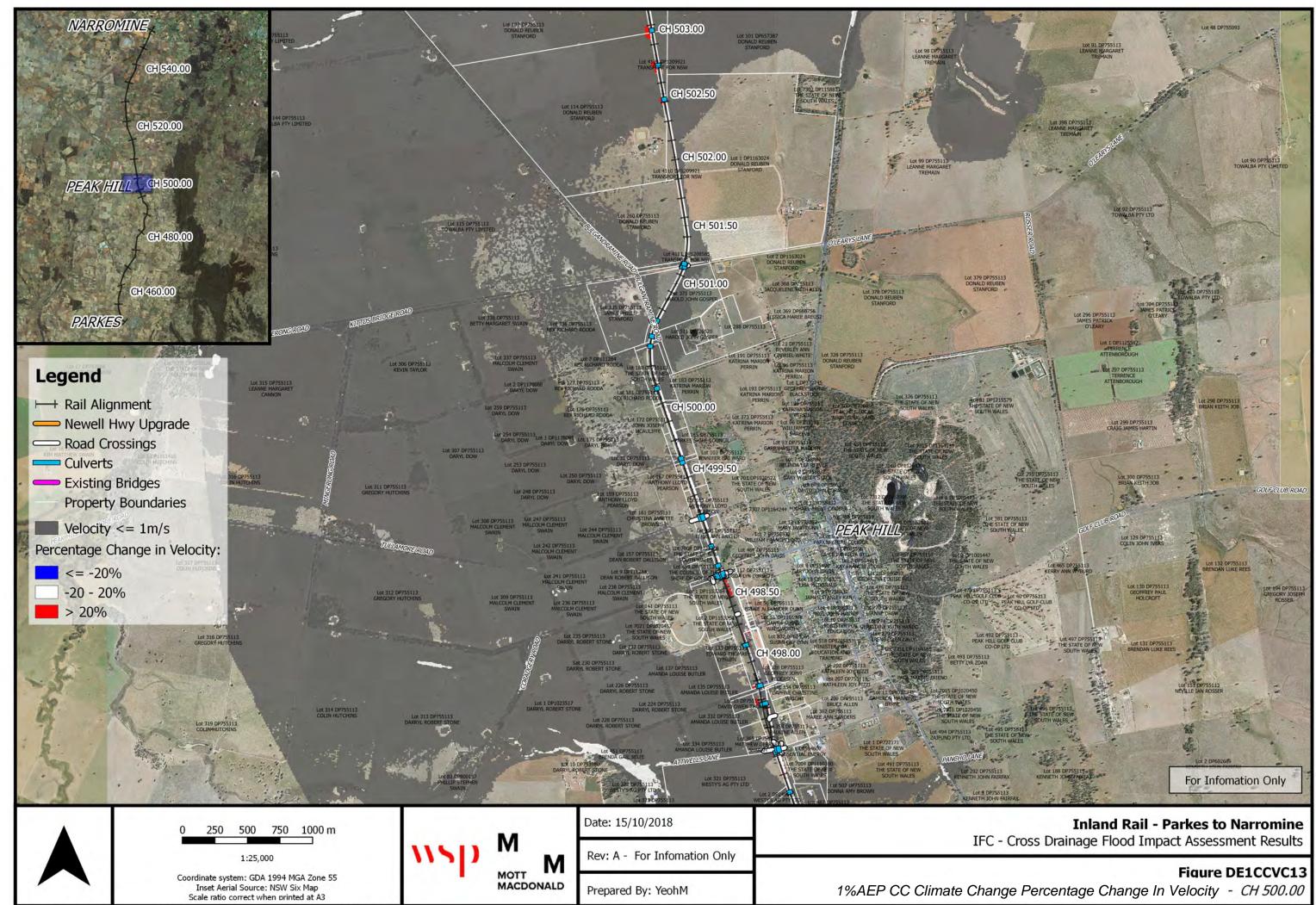


Prepared By: YeohM

gy 2 IR P2N\_1 01 WIP Flooding and Drainage QGIS Map vject.qgs - 2.18.21

Coordinate system: GDA 1994 MGA Zone 55 Inset Aerial Source: NSW Six Map Scale ratio correct when printed at A3

Figure DE1CCVC12 1%AEP CC Climate Change Percentage Change In Velocity - CH 495.00



E: 12dSyneray 12 UR P2N	1 01 WIP Flooding an	nd Drainage\OGIS Mapping\Individua	Property Maps Mapping	Full Project.oos - 2.18.2

#### NARROMINE

CH 520.00

CH 540.00

PEAK HILL CH 500.00

CH 480.00

#### CH 460.00

#### PARKES

#### Legend

→ Rail Alignment - Newell Hwy Upgrade Existing Bridges **Property Boundaries** Velocity <= 1m/s

### Percentage Change in Velocity:

<= -20% -20 - 20% > 20%

#### 250 500 750 1000 m 0 1:25,000 Coordinate system: GDA 1994 MGA Zone 55 Inset Aerial Source: NSW Six Map Scale ratio correct when printed at A3

Lot 144 DP755113 OWALBA PTY LIMITED

0



мм	Date: 15/10/2018				
	Rev: A - For Infomation Only				
MOTT MACDONALD	Prepared By: YeohM				

CH 507.00

CH 506.50

CH 506.00

CH 505.5

CH 505.00

CH 504.50

CH 504.00

CH 503.50

CH 503.00

CH 502.50

CH 502.00 Lot 1 D

CH 501.50

Lot 39 DP755093

## By: YeohM

1%AEP CC Climate Change Percentage Change In Velocity - CH 505.00

rgy |2 |IR P2N\_1 |01 WIP |Flooding and Drainage |QGIS Ma noject.ggs - 2.18.21



CH 520.00 CH 520.00 CH 500.00	Lot 2 DPSR1587 DORALD REUBEN STANFORD CH 510.50 CH 510.50 CH 510.00	SHARAHS ACCESSIROAD
CH 480.00 CH 460.00 PARKES>	Let 2 D91164491 CFH 509.50 CFH 509.50 CFH 508.50	Let I DPS0729 GRRY CARL KOPP Lot I D9372113 GARRY CARL KOPP
<ul> <li>Rail Alignment</li> <li>Newell Hwy Upgrade</li> <li>Road Crossings</li> <li>Culverts</li> <li>Existing Bridges Property Boundaries</li> <li>Velocity &lt;= 1m/s Percentage Change in Velocity:</li> </ul>	Lot 3 DP1164491 CH 508.00 Lot 2 DP355123 EVVALUAA PTV LIMITED CH 507.50 CH 507.50	Lot 39 DP755093 TOWALBA PTY LIMITED
Per centrage change in velocity.	Lie 11 Descosso Towalda PTY LIMITED TAGLAN VIX LIMITE CH 506-50 TAGLAN VIX LIMITE CH 506-50	
List - 0-250 500 750 1000 m	Date: 15/10/2018	
1:25,000 Coordinate system: GDA 1994 MGA Zone 55 Inset Aerial Source: NSW Six Map Scale ratio correct when printed at A3	Rev: A - For Infomation Only Prepared By: YeohM	1%AEP CC Climate Chang



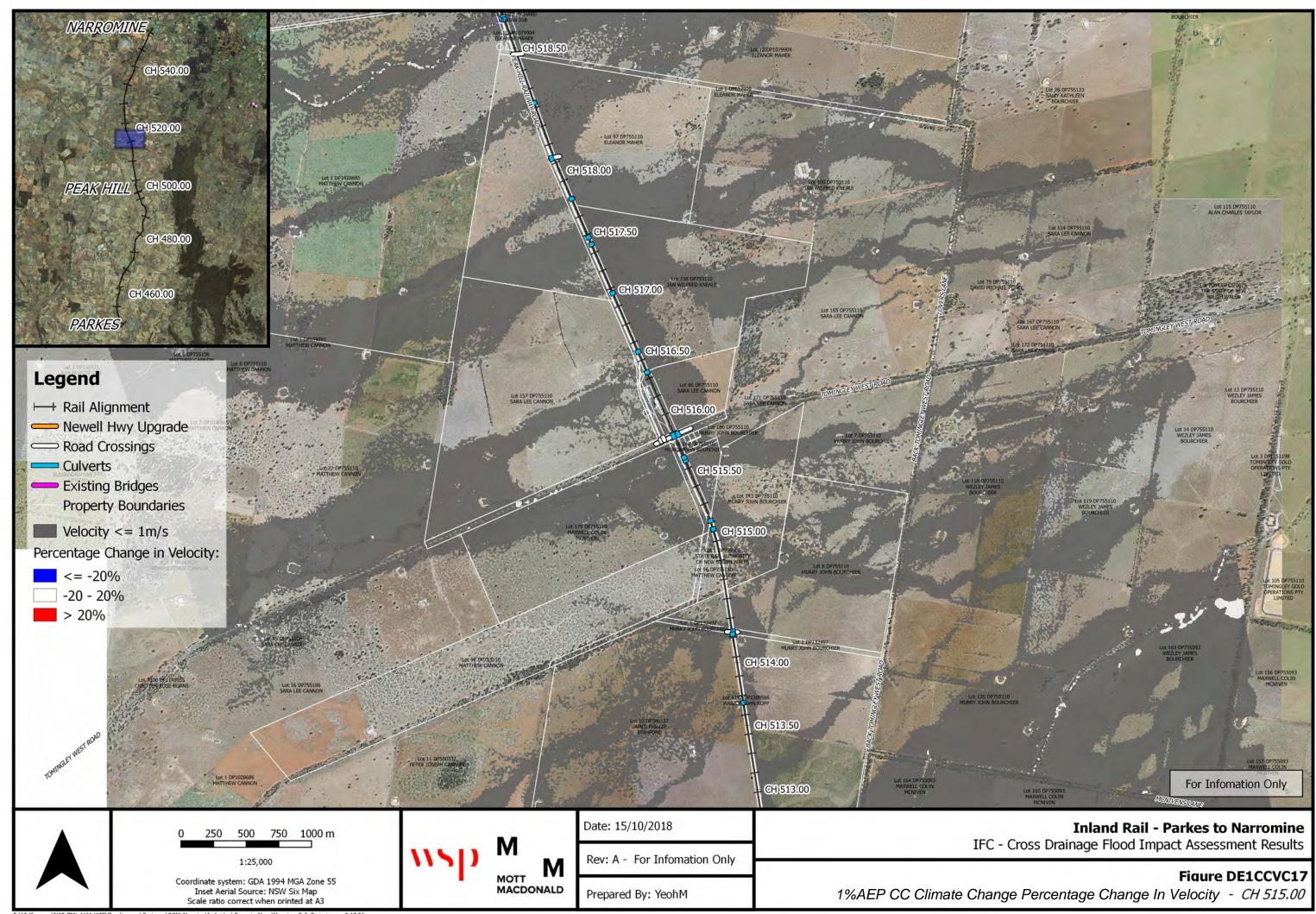
1%AEP CC Climate Change Percentage Change In Velocity - CH 510.00

CH 520.00 CH 520.00	Lor 173 DP755 LO MCNUEN	HURY A	CHISTISCOU UNER JOIN BOURCHER MATHEW CANON ALTING MATHEW CANON MATHEW CANON MATH	Lit 118 DP755110 WEZLEY JAMES BOURCHER BURCHER
PEAK HILL CH 500.00 CH 480.00 CH 460.00 PARKES	c	LA 10 DESB032 AMESE PHILLIP STANFORD	CH 513.50 CH 513.00 CH 512.50	Lot 164 DP755093 MAXWELL COLIN MCNIVEN
<ul> <li>Legend</li> <li>Rail Alignment</li> <li>Newell Hwy Upgrade</li> <li>Road Crossings</li> <li>Culverts</li> <li>Existing Bridges Property Boundaries</li> <li>Velocity &lt;= 1m/s Percentage Change in Velocity:</li> </ul>		Lot 2 DPSI 557 DOMAD PEIREM STANFORD	CH 512.00 Ld 4114 Fr208586 WRICK THIN KOPP CH 5111.50 CH 5111.00	Lot 1 DP53744 MAXWEL COLIN MORIVEN DOTATO PP755093 DOTATO PP75509 DOTATO PP75509 DOTATO PP75509 DOTATO PP75500 DOTATO PP75500 DOTATO PP75500 DOTATO PP75500 DOTATO PP75500 DOT
<ul> <li>&lt;= -20%</li> <li>-20 - 20%</li> <li>&gt; 20%</li> </ul>		ot 2 0P1164491	Lut 40 DP75593 WARLOX JOHN KOP CH 510.00 CH 510.00 CH 509.50 CH 509.00	Lot 159 DP1103519 WARICK JOHN KOPP Lot 1 DP372118 GARRY CARL KOPP Lot 2 DP507929 CARRY CARL KOPP
0 250 500 750 1000 m		м	Date: 15/10/2018	IFC - 0
1:25,000 Coordinate system: GDA 1994 MGA Zone 55 Inset Aerial Source: NSW Six Map Scale ratio correct when printed at A3	wsp		Rev: A - For Infomation Only Prepared By: YeohM	1%AEP CC Climate Chang

E: |12dSynergy|2|IR P2N\_1|01 WIP|Flooding and Drainage|QGIS Mapping|Individual Property Maps|Mapping\_Full\_Project.qgs - 2.18.21



Figure DE1CCVC16 ge Percentage Change In Velocity - CH 512.00



2 IR P2N\_1 01 WIP Flooding and Drainage QGIS vject.qgs - 2.18.21

NARROMINE		DAVID COLIN MCARE CH1523.00 Lot 24 DP755123 JOHN GREGORY MAHER		
CH 540.00	ECORY MAHER Lot 51 DP/5	CH 522.50		
CH 520.00	JOHN GREGORY	REAKHING	Los 16 DP755123 ELEANOR MAHER	
PEAK HILL CH 500.00		CH 522.00		
CH 480.00	23 RREY	Lot 4114 291208589 RONALD ALTHUR CARR		*
CH/460.00	Lot \$2 DP/75123 UNIVE MAREE STAR	KEY CH 521.00	LOK 55 DP755123 LYNNE MAREE SHARKEY	
PARKES		GH 520.50	and the second	Lot 54 DF ELEANOR
Legend		Lot 2 Story Stat Stateford Story Stat STATEford Stored		4
Rail Alignment	Los 39 0P/255123 STAFFORD ACHARD JULIAN JOB	CH 520.00		***
Culverts	the second se	TOUS ROAD CH 519.00	0	ر م ا
Existing Bridges Property Boundaries	Character 19	CANOCE CONSISTENCE	Lot 12 DP1079904 ELEANOR MAHER	
Velocity <= 1m/s		CH 518:50		
Percentage Change in Velocity:			LOT 1 DR52533 ELEANOR MALER	and the second
-20 - 20% > 20%			Lot 97 DP755110 ELEANOR MAHER	2
LOT 1 DP110143 KIM FAYETTE DOB	Lot 1 DP1028685 MATTHEW CANNON	and the second sec	CH 518.00	Q.
		A CONTRACTOR	CH 517250	1.
Let 1 DP52029 Kit H APTIG 20 Kit M HARTIE 208		Lot 157 DP755110 SARA LEE CANNON	CH 517.00	
0 250 500 750 1000 m		Date: 15/10/2018		
	M M	Daw A Fau Information Only	1	IFC -

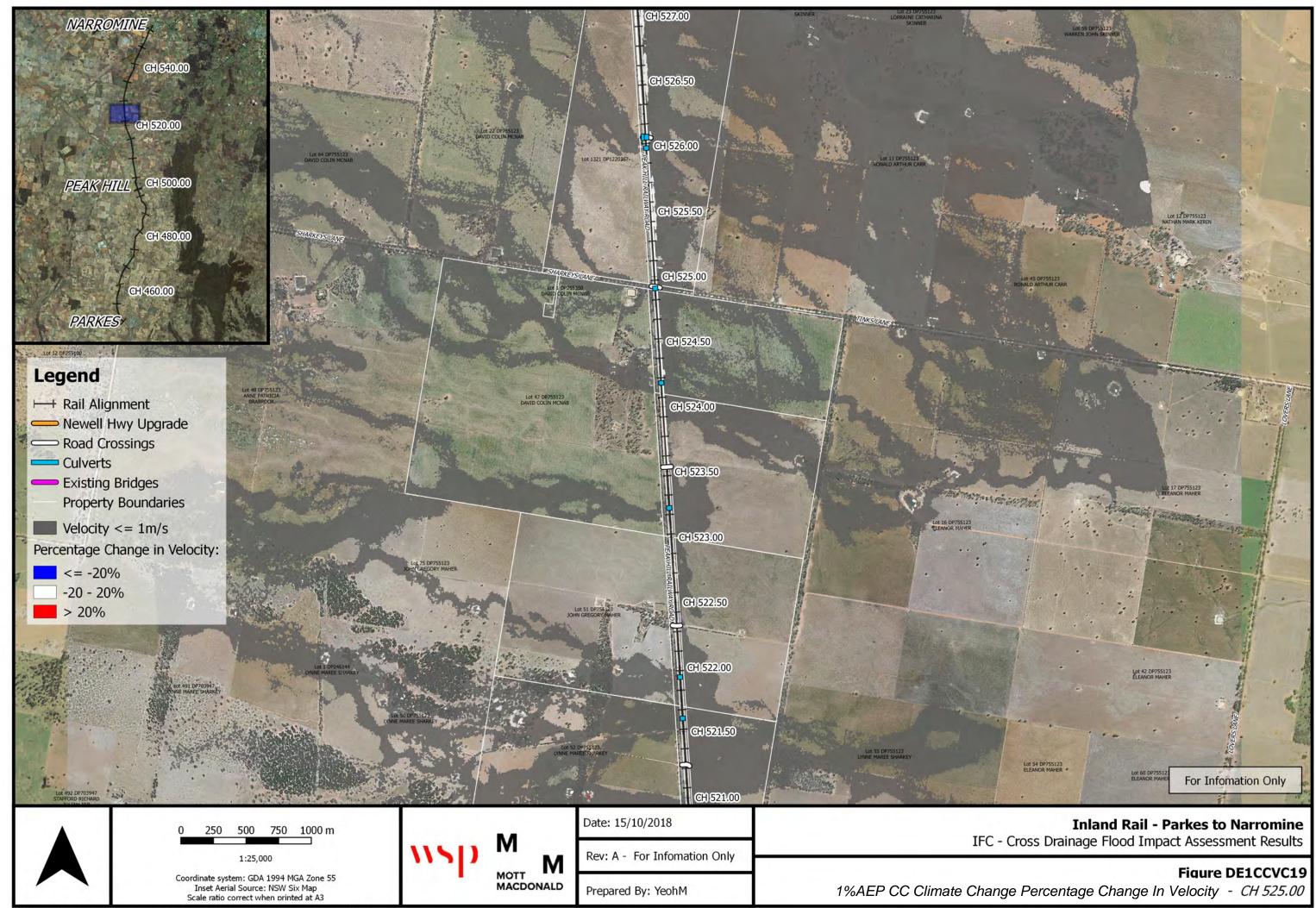
1:25,000
Coordinate system: GDA 1994 MGA Zone 55 Inset Aerial Source: NSW Six Map Scale ratio correct when printed at A3



	Dute: 13/10/2010		
м	Rev: A - For Infomation Only		
ALD	Prepared By: YeohM		



Figure DE1CCVC18 1%AEP CC Climate Change Percentage Change In Velocity - CH 520.00



y 2 IR P2N\_1 01 WIP Floo noject.ggs - 2.18.21

NARROMINE		Lot 35 DP755123 AMN-LOUISE TSTONESTRET	ROBERT SIDAEC HUNT
CH 540.00	Lot 2 DP75512 ANN-LOUISE STONESTREE	I St I	
	COLEDP755123 ANN-LOUISE STOMESTREET	Lot 4 DP755123 ANN-LOUISE STOK STREET	
CH 520.00 Lot 10 DP755109 MATTHEW WAITER RAE		CH 530.00	Lot 36 DP755123
PEAK HILL CH 500.00		Le pour personne The state of the w SOUTH WALL	Lot 322 DE609593 WARREN JOHN SKINNEF
PEAN MILLS	Server 1 C	LAT 1 DP1051077 AAN ROSS THIDALE CEN 5229.50	
CH 480.00	CRAST -	OTTO A STATE OF THE OTTO A	CATROAD
CH 460.00			
PARKES	1 - And		UNANGAR
STUART CAMPBELL MALL	Let J DPI05796 Matthew Wolfen Rae	GH 523.50	
Legend			ot 2 DP1067496 RAINE CATHARINA SKINNER
→ Rail Alignment → Newell Hwy Upgrade		Lot 474-091208589 ROMALD ARTHUR CARR	Lor 23 DP755123 LORRAINE CAMPARINA SICHVER
Culverts			
Existing Bridges Property Boundaries	And Anna Anna Anna Anna Anna Anna Anna A		
Velocity <= 1m/s		CH 527.00	
Percentage Change in Velocity: <= -20%			
-20 - 20%		CH 526.50	
> 20%	Lot 22 DP255123 DAVID COULT MICRAB		
Lot 64 DP755123 DAVID COLIN MCINAB		Lot 1321-091220367	Lot 11 DP/55123 RONALD ARTHUR CARR
JONES ROAD	- Addition - Addition		
		CH 525.50	
Lot 12 DP755109 TONY ROBERT DIXON Lot 48 DP755123 ANNE PATRICIA BRADROCK			
	Lot 47 DP/353123 DAVID COLIN MCNAB	CH 525.00 Date: 15/10/2018	
0 250 500 750 1000 m 1:25,000	NSD M M	Rev: A - For Infomation Only	IFC -
Coordinate system: GDA 1994 MGA Zone 55 Inset Aerial Source: NSW Six Map Scale ratio correct when printed at A3	MOTT MACDONALD	Prepared By: YeohM	1%AEP CC Climate Chang



Figure DE1CCVC20 ge Percentage Change In Velocity - CH 530.00

CH 540.00		R CHAPMAN FARIES	CH 535.50
CH 520.00 PEAK HILL CH 500.00	ara france. Reference So	CH 53	4.50
CH 480.00 CH 460.00 PARKES	LOI JUORYSSISS- RICHARD DAIE CHAPMAN	CH 534.0	
Legend Rail Alignment Newell Hwy Upgrade Road Crossings Culverts Existing Bridges Property Boundaries	Lis 5 DP755123 Mini-Louga Ref.	CH 532.50 CH 532.00	LIGE 62 DP755 123 ROBERT SIDNET HUNT LIGE 63 DP155 123 ANTHONY GRAAT STONEST REET
Velocity $\leq 1 \text{ m/s}$ Percentage Change in Velocity: $\leq \leq -20\%$ $\geq -20 - 20\%$ $\geq > 20\%$	Lot 3 DP755123 STONESTREET	CH 531.50 CH 531.00	
Lot I DP0 179830 JAMES JOHN RAE REEDUDADOLE	GREEPSSL2 AWLOUSE STORESTREET UP AVECUSE STORESTREET UP AVEC UP AVEC U	CH 530.50 Lot 15 0P755123 CH 530.00 CH 530.00	Let 321 DP609593
0 250 500 750 1000 m	М	Date: 15/10/2018	IFC - 0
1:25,000 Coordinate system: GDA 1994 MGA Zone 55 Inset Aerial Source: NSW Six Map Scale ratio correct when printed at A3	MOTT MACDONALD	Rev: A - For Infomation Only Prepared By: YeohM	1%AEP CC Climate Chang
EU122Guarmel2102 02W 1101 W/DEfecting and Defected OCIC Manufacture (Manufacture Manufacture Coll Deviations - 2 19 21			



Inland Rail - Parkes to Narromine Cross Drainage Flood Impact Assessment Results

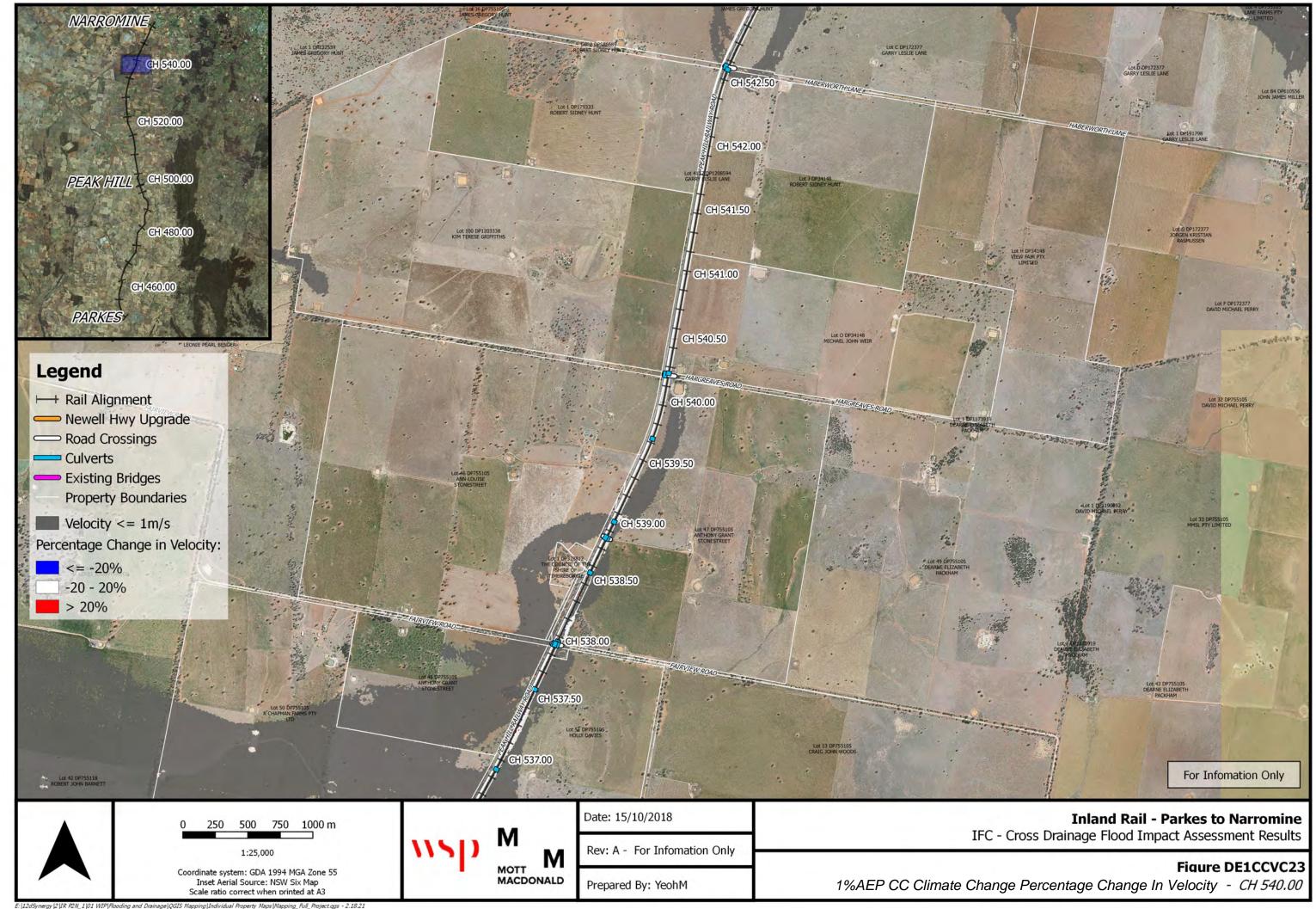
Figure DE1CCVC21 ge Percentage Change In Velocity - CH 533.00

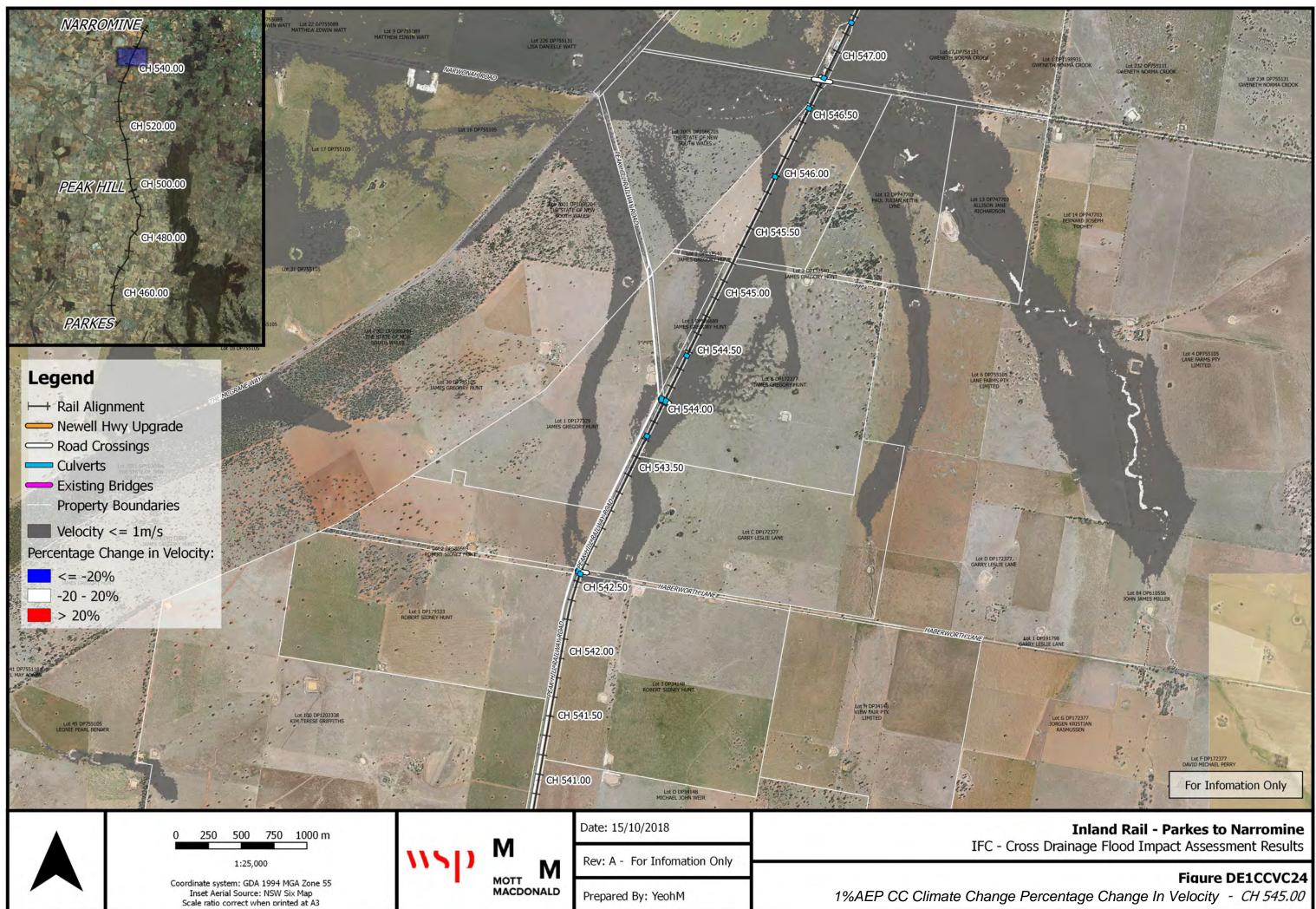
CH 540.00	Log 45 DP755105 LEONIE PEAR: BENDER:	Lot 46 DP755105 AMM-DUISE AMMEDUISE	39.00
CH 520.00		STONESTRET STONESTRET THE COUNCL OF THE SHIRE OF CH 538.50	LOC 47 DP/25 105 ANTHONY DRAW STORESTREET
PEAK HILL CH 500.00		VIEWROAD CCH 538.00	EAIRVIEW ROAD
CH 480.00		GHI 537.50	
CH 460.00 PARKES	Lot 50 DP755105 R GHAMAN FARMS PTY LTD	CH 537.00	
Legend		CH 536.50	
<ul> <li>Rail Alignment</li> <li>Newell Hwy Upgrade</li> <li>Road Crossings</li> <li>Culverts</li> <li>Existing Bridges Property Boundaries</li> </ul>		CH 536.00 Lot & prossios Hally pavies	
Velocity <= 1m/s	CH 535.0	0	
Percentage Change in Velocity: <= -20% -20 - 20%	CH 534.50	d d	<u>,</u>
> 20%	CH 534.00		
and the second of the second o		Life 62-07759123 OBERT SIDNEY HUNT	a series and a series of the s
Lot 10 DP755109 MATTHEW WALLER RAE	CH 533.50	Lot 63 DP7551 ANTHONY GRA STONESTREE	123 Ref
	CH 533.00		· · · · · · · · · · · · · · · · · · ·
0 250 500 750 1000 m	Date: 15/10/	2018	IFC -
1:25,000	MOTT M Rev: A - For	r Infomation Only	1.0
Coordinate system: GDA 1994 MGA Zone 55 Inset Aerial Source: NSW Six Map Scale ratio correct when printed at A3	MACDONALD Prepared By	: YeohM 1%A	EP CC Climate Chang



Inland Rail - Parkes to Narromine - Cross Drainage Flood Impact Assessment Results

Figure DE1CCVC22
1%AEP CC Climate Change Percentage Change In Velocity - CH 535.00





rgy |2 |IR P2N\_1 |01 WIP |Flooding and Drainage |QGIS Ma vject.qgs - 2.18.21

