

**EUROA WORKING GROUP** 

# **AGENDA: MEETING 3**



NO.	AGENDA ITEM	TOPIC LEADER
1	Open meeting, welcome	Todd Beavis
2	Actions from last meeting	Todd Beavis
3	Adoption of minutes	Todd Beavis
4	Conversations with community	Group
5	Noise report	Simon De Lisle
7	Break	
8	Requirements	Ed Walker
9	Explore options (continued)	Ed Walker
10	Other business	Todd Beavis
11	Future meetings	Todd Beavis
12	Close meeting	Todd Beavis



#### **Inland Rail**

Enhancing the North East Rail line to allow for double-stacked freight train clearance

## **ACTIONS FROM LAST MEETING**




#### NO. ACTIONS

- 1 Stop all planned communication, including the Q&A campaign in the paper
- 2 Provide baseline noise monitoring report, including noise logger locations
- 3 Information on oversize vehicle routes and limits through Euroa
- **4** Explore the possibility that the road underpass could be limited to smaller vehicles
- 5 Investigate whether flooding or traffic studies are available
- 6 Present more information on road under rail and bridge replacement variations

## **ADOPTION OF MINUTES**



- Will include attendance, apologies, declarations of interest; and a record of topics discussed and assigned actions.
- Be reviewed and approved for circulation to members by ARTC and the Chair.
- Be circulated to all members for review and to confirm accuracy. Any request for major changes to the minutes must be sent in writing to ARTC and forward to the Chair, to be tabled for agreement at the next Working Group meeting.
- Be published on the ARTC website once approved.
   Any confidential information will be redacted from the minutes published on the ARTC website.



## **CONVERSATIONS WITH COMMUNITY**



- How has the community responded to your conversations around the Working Group?
- What are you hearing?
- What questions are people asking?

#### **NOISE AND VIBRATION**



#### Last meeting:

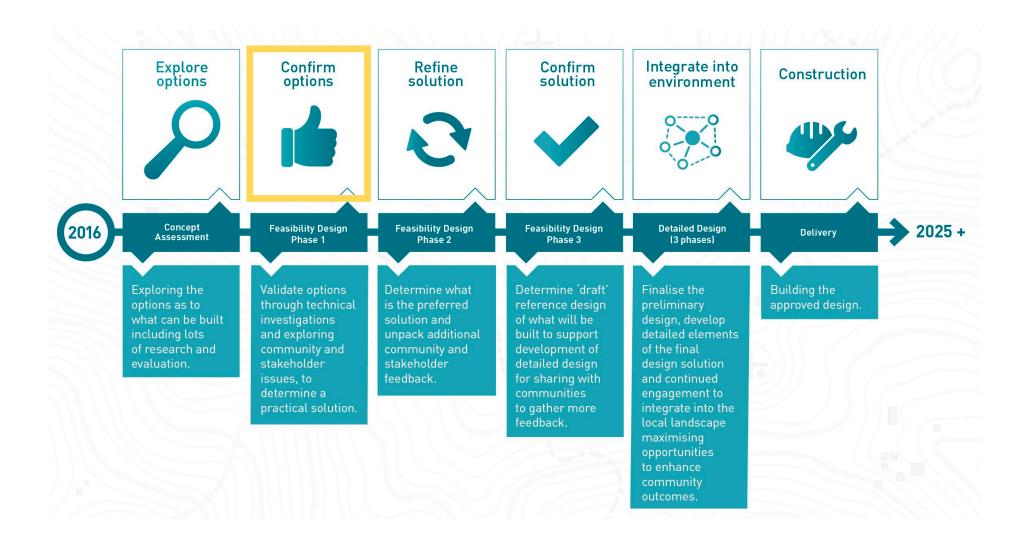
- ARTC has adopted NSW Rail Infrastructure Noise Guideline (RING) – most stringent noise policy in Australia
- Baseline monitoring for current levels of freight and passenger services has been conducted – awaiting report
- Predictive modelling conducted on previous preferred solution
- Further noise and vibration assessments will be undertaken on preferred solution

#### Tonight:

Simon De Lisle, SLR Consulting

## **INLAND RAIL PROCESS TIMELINE**





## **COMMUNITY REQUIREMENTS**



# Opportunity to enhance Euroa

The primary requirement from the Euroa community is to make sure the opportunity afforded by this project to improve the station precinct is delivered

## **COMMUNITY REQUIREMENTS**



1. Communication and consultation

- 2. Station precinct design
- 3. Connectivity with town
- 4. Accessibility and safety

These requirements were based on information collected during the following discussions and research:

- ARTC engagement events
- IPSOS market research
- EWG Meeting #1
- EWG Meeting #2
- Ongoing community feedback

## **COMMUNICATION AND CONSULTATION**




- Rigorous and transparent consultation process
- Clear explanations of the rationale behind all major design decisions, communicated in a transparent and timely manner
- Technical information presented in a way that assumes no prior knowledge, so the entire community can participate in discussions



## STATION PRECINCT DESIGN






- Modernise the look of the station whilst also respecting Euroa's heritage
- Incorporate open spaces around the station for community use
- Design should be a new landmark that Euroa can be proud of

## **ACCESSIBILITY AND SAFETY**




- Improve the accessibility and safety of the station and station precinct
- Maintain vehicle access to station
- Proper consideration for requirements of older community members
- Improve pedestrian access, including from the north-west
- Address existing perception of safety issues due to lack of visibility and poor lighting



## **CONNECTIVITY WITH TOWN**





- Design should ensure connectivity between the station precinct and the town centre
- Design should address the perceived divide in the town caused by the existing bridge
- The rail crossing is crucial as a local and regional connection
- Improve existing pedestrian access across tracks
- Connections to and from site should service the needs of its active elderly community, pedestrians, and all modes of transport

# REQUIREMENTS FROM STRATHBOGIE COUNCIL

Ongoing discussions regarding specific requirements from Council



## **OPTIONS CONSIDERED**



We have investigated the following options for Euroa:

Bridge removal (Group agreed no further investigation is required)

Track lowering (Group agreed no further investigation is required)

Road under rail (Option remains under investigation)

Rail over road (Group agreed no further investigation is required)

Bridge replacement (Option remains under investigation)

## ROAD UNDER RAIL



#### **Description**

- Existing road bridge removed
- Existing Railway St and Station Access ramps removed
- Modification or relocation of pedestrian underpass
- Major works streets raised, intersections and properties impacted

#### Construction

Disruption to traffic and train services

#### **Benefits**

Minor reduction in road noise

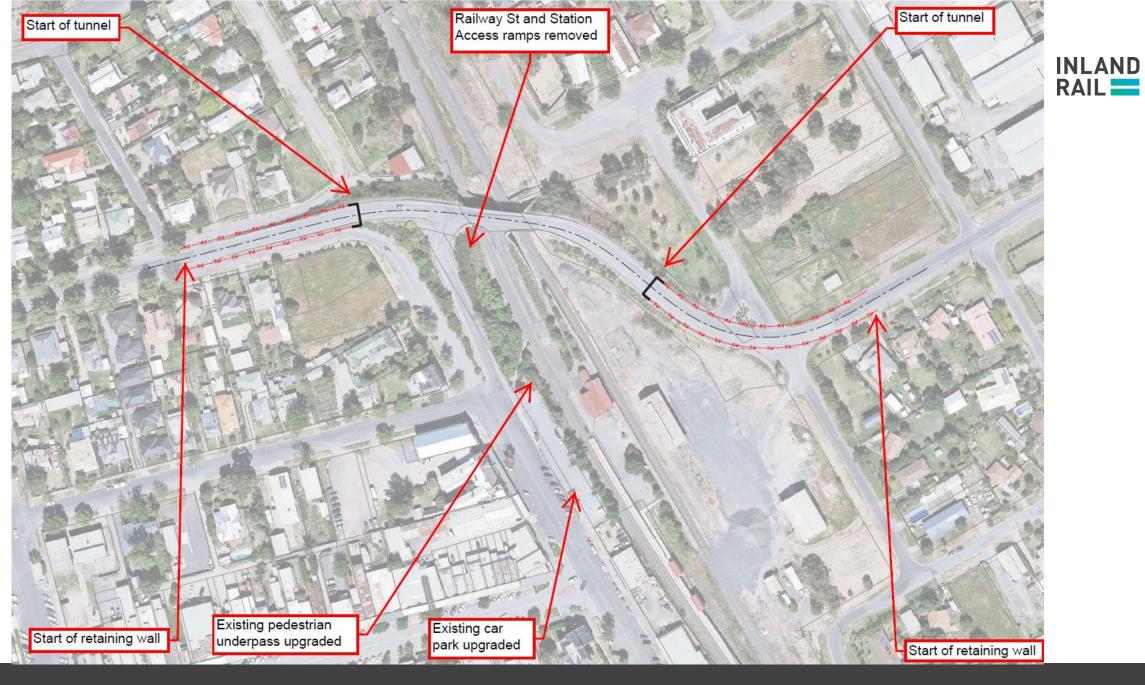
#### Challenges

- Changed station access no direct vehicle access to station
- Relocation of gas pipeline
- Significant work to mitigate risk of flooding –
   large pumps and sumps, potential levees
- High cost (\$\$\$\$\$)

# **ROAD UNDER RAIL**









### **BRIDGE REPLACEMENT**



#### Description

- New bridge with straighter alignment
- Existing Railway Street and Station Access ramps removed
- Traffic island at Elliot Street intersection

#### Construction

- Bridge built offsite minimising impacts on traffic
- No disruption to passenger and freight movements

#### **Benefits**

- New, modern and safer bridge
- Improved road alignment wider lanes
- Upgraded pedestrian access DDA compliance
- Upgraded intersections
- Cost (\$\$)

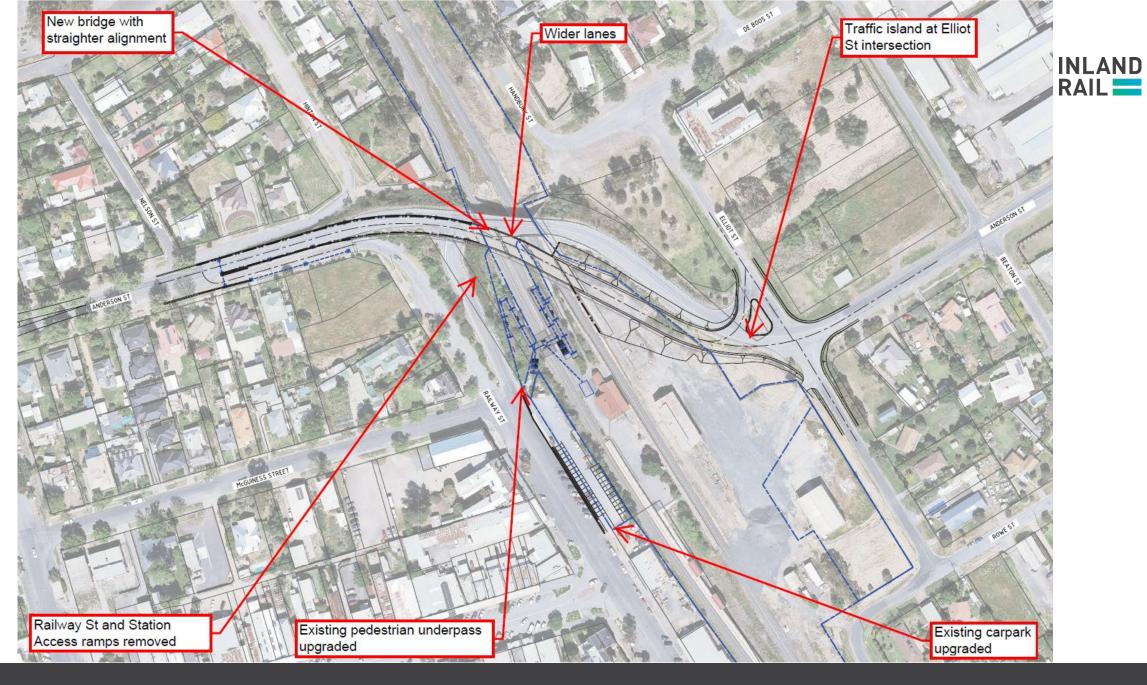
#### Challenges

- Impacts direct access to platform station access road and Railway Street connections removed
- Potential for increased traffic on residential streets
- Visual impact of higher bridge

# **BRIDGE REPLACEMENT**







# BRIDGE REPLACEMENT TRACK RECONFIGURATION



#### Description

- New bridge with straighter alignment
- Existing Railway Street and Station Access ramps removed
- East track removed, new West track built
- New West platform
- Single span for trains to pass

#### Construction

- Bridge built offsite minimising impacts on traffic
- No disruption to passenger and freight movements

#### **Benefits**


- New, modern and safer bridge
- Improved road alignment wider lanes
- Upgraded pedestrian access DDA compliance
- Opens up space on Railway Street

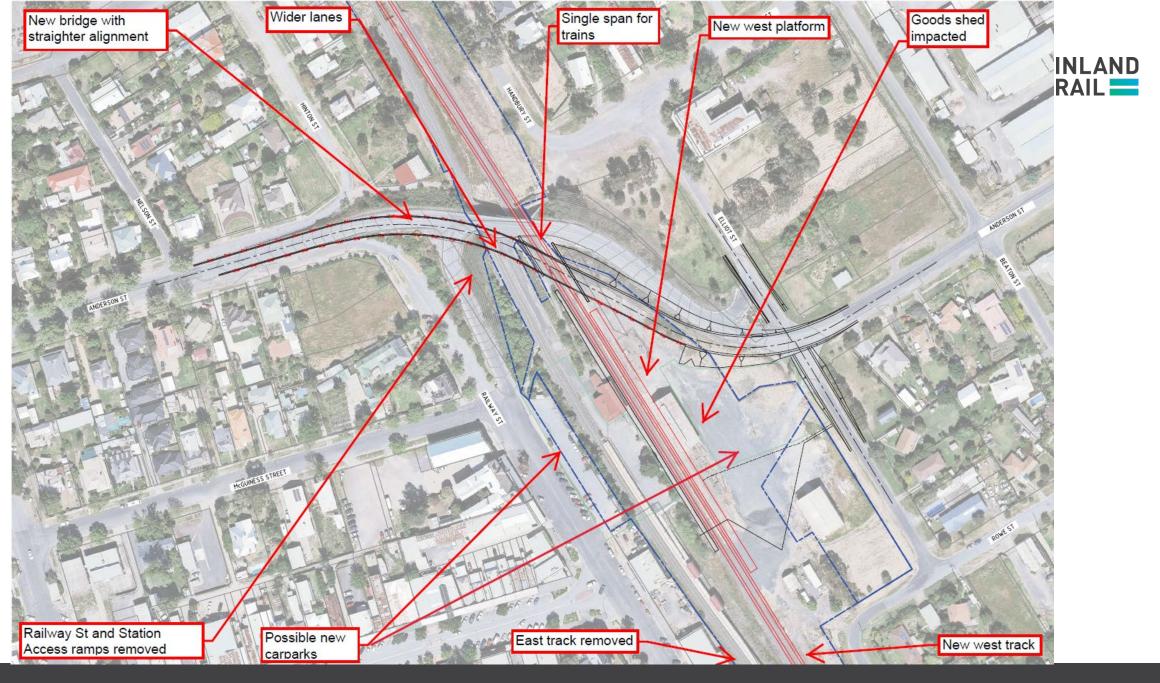
#### Challenges

- Potential for increased traffic on residential streets
- Visual impact of higher bridge
- Goods shed impacted/demolished
- Higher cost (\$\$\$)

# **BRIDGE REPLACEMENT** TRACK RECONFIGURATION







# BRIDGE REPLACEMENT TRACK RECONFIGURATION AND ROAD CONNECTION



#### **Description**

- Current bridge replaced with higher bridge
- Existing Railway Street and Station Access ramps removed
- East track removed, new West track built
- New West platform
- Double span for trains and vehicles to pass

#### Construction

- Bridge built offsite minimising impacts on traffic
- No disruption to passenger and freight movements

#### **Benefits**

- New, modern and safer bridge
- Improved road alignment wider lanes
- Upgraded pedestrian access DDA compliance
- Opens up space on Railway Street
- Connection between Railway and Hinton Streets

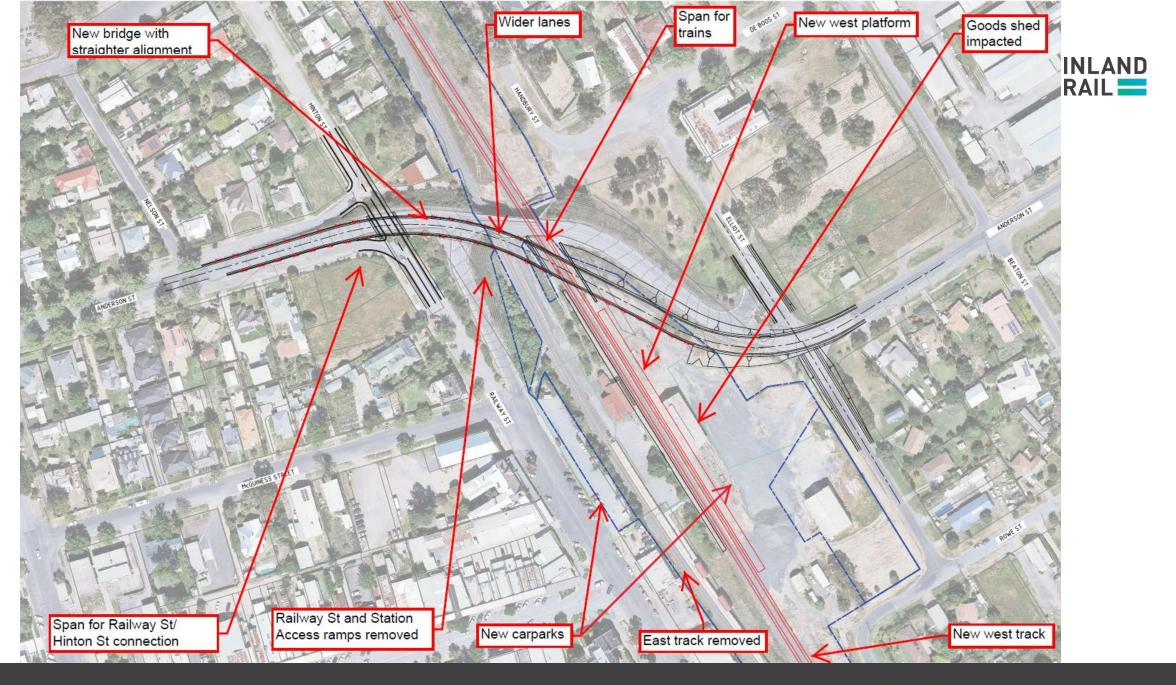
#### **Disadvantages**

- Potential for increased traffic on residential streets
- Visual impact of higher bridge
- Goods shed impacted/demolished
- High cost (\$\$\$\$)

# **BRIDGE REPLACEMENT** TRACK RECONFIGURATION AND ROAD CONNECTION







## **FUTURE MEETINGS**



- 1. Topics for discussion
- 2. Proposed date for next meeting: Monday, September 16 at 6pm

Location to be discussed



Thank you for your participation